# **Clean Energy Development and Sevices (CEDS)**

## **Property Information Sheet**



Property or Site Name **Address** City State Zip County

Catawba Hospital 5525 Catawba Hospital Dr Catawba, VA 24070 **Roanoke County** 

**Property Size Acres GPS** Coordinates

649.34 acres 37.391441, -80.110971

Number of sites in Parcel

Annual Energy Usage (Parcel) 2,815,800

**Utility Provider** 

Dominion

Area for Potential PV Installation 24.2 acres



Google Earth 3D Image

Table 1: Solar PV Potential for Property.

Solar Array needed to meet Annual Kwh Demand Number of 250 watt panels needed Annual Solar Insolation at Site Acres needed for Array (8 acre per MW)

2.1 MW (2134 kW DC) 8,536

4.82 (kWh/m2/Day)

17 acres

#### Site overview

The Catawba Hospital parcel is mostly forested with steep slopes. There are areas of open pasture that may be suitable for PV. There are also some south-facing slopes that could be utilized.

**Facilities within the Parcel** Catawba Hospital

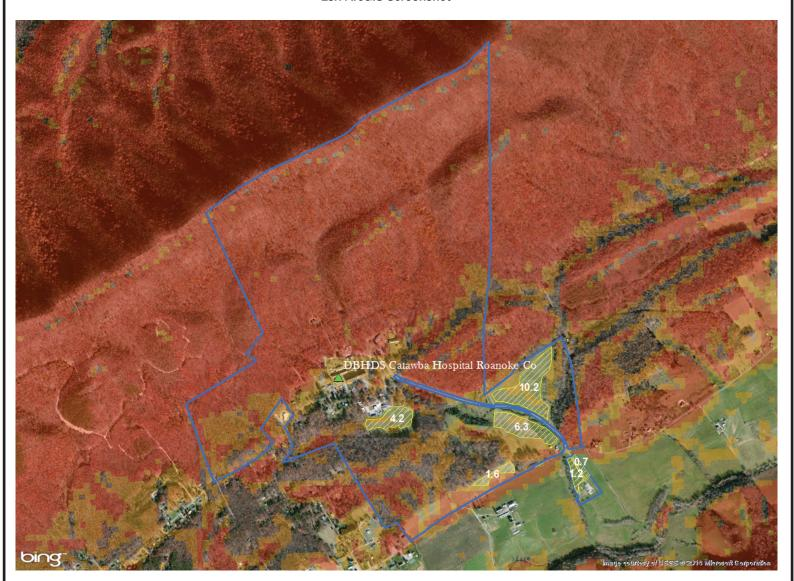
**Nearby State Entities** None



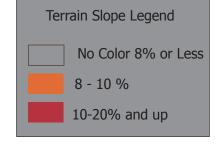
Catawba Hospital 5525 Catawba Hospital Dr Catawba, VA 24070 Roanoke County

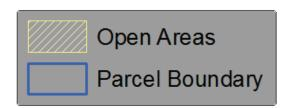


#### Esri ArcGIS Screenshot









Catawba Hospital 5525 Catawba Hospital Dr Catawba, VA 24070 Roanoke County

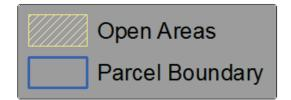


#### **Esri ArcGIS Screenshot**









Catawba Hospital 5525 Catawba Hospital Dr Catawba, VA 24070 Roanoke County



### **Google Earth Screenshot**



