Clean Energy Development and Sevices (CEDS)

Property Information Sheet



Property or Site Name Address City State Zip Eastern State Hospital 4601 Ironbound Rd Williamsburg, VA 23188 James City County

Property Size Acres GPS Coordinates

County

499.19 acres 37.290083, -76.735724

Number of sites in Parcel

Annual Energy Usage (Parcel) 9,201,500 Utility Provider Dominion

Area for Potential PV Installation 16.4 acres



Google Earth 3D Image

Table 1: Solar PV Potential for Property.

Solar Array needed to meet Annual Kwh Demand

Number of 250 watt panels needed

Annual Solar Insolation at Site

Acres needed for Array (8 acre per MW)

Roof Area

6.7 MW (6669.2 kW DC)

26,677

5.04 (kWh/m2/Day)

53 acres

35,792 Sq Ft

Site overview

The Eastern State Hospital Parcel is mostly forested and is split by HWY 199. The site has several small open areas where PV could be placed.

Facilities within the Parcel

Eastern State Hospital

Nearby State Entities

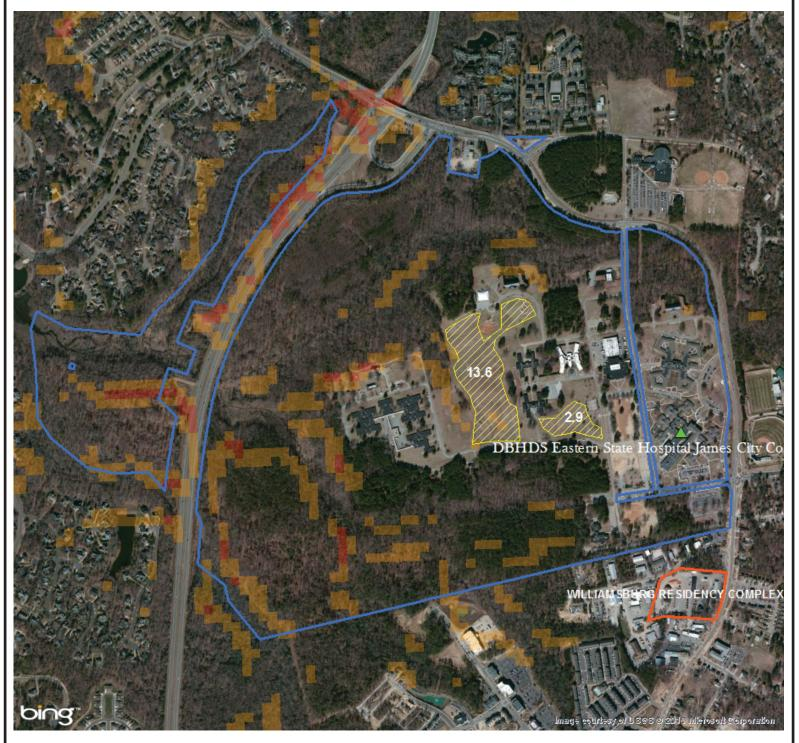
VDOT Williamsburg Residency Complex is near the south side of the parcel boundary. The annual demand for this site is 246,000 kWh according to Dominion data.



Eastern State Hospital 4601 Ironbound Rd Williamsburg, VA 23188 James City County

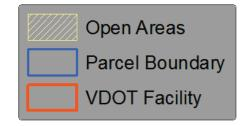
Esri ArcGIS Screenshot











Eastern State Hospital 4601 Ironbound Rd Williamsburg, VA 23188 James City County

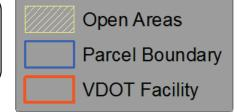


Esri ArcGIS Screenshot





Orange areas on rooftops represent available areas where PV panels may be placed. Available area may increase or decrease depending on shade analysis, and structural inspection.



Eastern State Hospital 4601 Ironbound Rd Williamsburg, VA 23188 James City County



Google Earth 3d Screenshot





