Clean Energy Development and Sevices (CEDS)

Property Information Sheet

Property or Site Name Address City State Zip County

SW VA Training Center DBHDS 160 Training Center Rd Hillsville, VA 24343 **Carroll County**

Property Size Acres **GPS** Coordinates Number of sites in Parcel Annual Energy Usage (Parcel) 482,000 kWh Utility Provider

89.9 acres 36.743690, -80.788532 1 ApCo



Virginia Departa Mines Minerals and Energy

Google Earth 3D Image

Area for Potential PV Installation 5.9 acres

Table 1: Solar PV Potential for Property.

Solar Array needed to meet Annual Kwh Demand Number of 250 watt panels needed Annual Solar Insolation at Site Acres needed for Array (8 acre per MW)

0.4 MW (360.1 kW DC) 1,440 4.89 (kWh/m2/Day) 3 acres

Site overview

The SW VA Training center has areas of forest, slopes and open grassy fields. There are slopes at the North end of the property that face south and could be utilized for a ground mount PV array.

Facilities within the Parcel SW VA Training Center (Dept of Behavioral Health and Development Services)

Nearby State Entities None

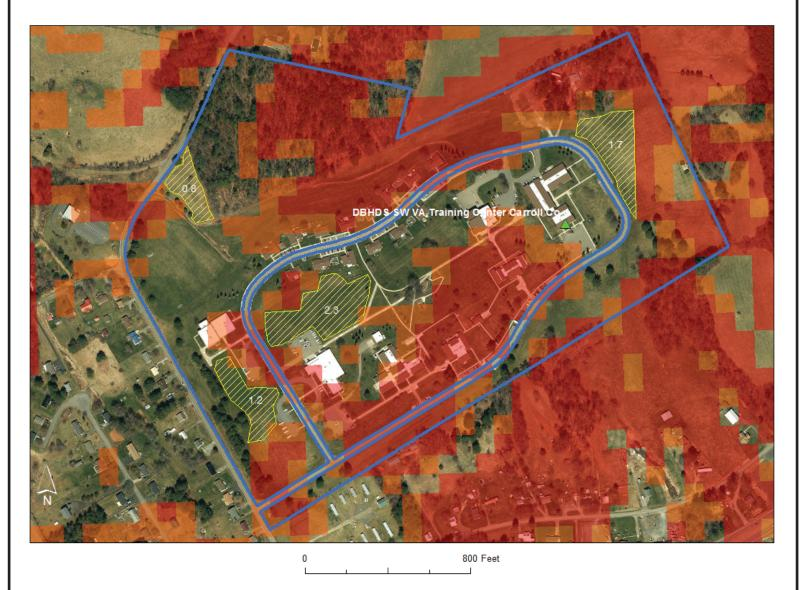


Center for Wind Energy at James Madison University PVS

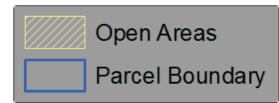
SW VA Training Center DBHDS 160 Training Center Rd Hillsville, VA 24343 Carroll County

Esri ArcGIS Screenshot









Center for Wind Energy at James Madison University PVS

SW VA Training Center DBHDS 160 Training Center Rd Hillsville, VA 24343 Carroll County

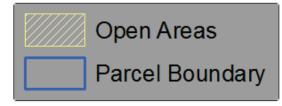


Esri ArcGIS Screenshot



The above open area can add an additional 3 acres to the overall open area acreage calculation. The area appears to be used as a soccer field. A site visit may yield more areas that could be utilized. The slopes on the north end of the property have a south-facing orientation.





SW VA Training Center DBHDS 160 Training Center Rd Hillsville, VA 24343 Carroll County



Google Earth 3d Screenshot

