Clean Energy Development and Sevices (CEDS)

Property Information Sheet

Property or Site Name Address City State Zip County

Haynesville Correctional Parcel 650 Barnfield Rd Haynesville, VA 22472 **Richmond County**

Property Size Acres **GPS** Coordinates Number of sites in Parcel 2 Annual Energy Usage (Parcel) 6,597,296 kWh Utility Provider

140.36 acres 37.958965, -76.669263 Dominion



Google Earth 3D Image

Area for Potential PV Installation 23.49 acres

Table 1: Solar PV Potential for Property.

Solar Array needed to meet Annual Kwh Demand 4.88 MW (4879 kW DC) Number of 250 watt panels needed 19,514 Annual Solar Insolation at Site 4.94 (kWh/m2/Day) Acres needed for Array (8 acre per MW) 39 **Roof Area** 79,515 Sq Ft

Site overview

The Haynesville Correctional parcel seems to include the VDOT Northern Neck Haynesville AHQ facility within the parcel. The parcel contains some forested slopes and a few flat, open areas.

Currently the parcel is owned by the Virginia Public Building Authority.

Facilities within the Parcel Haynesville Correctional Center Haynesville Correctional Unit #17

Nearby State Entities

VDOT Northern Neck / Haynesville AHQ Facility is within the parcel and North of the prison facility. The VDOT facility has an annual energy use of 102,233 kWh according to the Dominion COV list provided for this study.



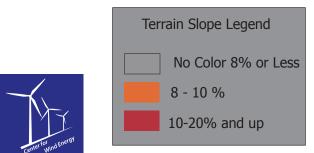


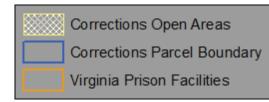
Haynesville Correctional Parcel 650 Barnfield Rd Haynesville, VA 22472 Richmond County

Esri ArcGIS Screenshot









Center for Wind Energy at James Madison University PVS



Corrections Open Areas Corrections Parcel Boundary Virginia Prison Facilities

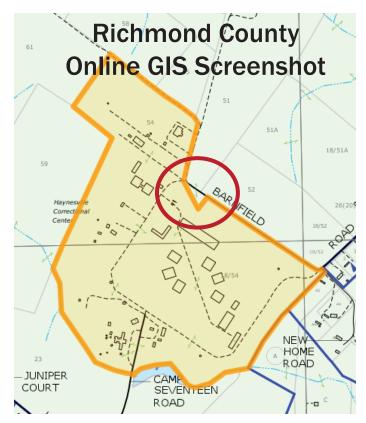


Haynesville Correctional Parcel 650 Barnfield Rd Haynesville, VA 22472 Richmond County



Dominion Meters within the Parcel

Dominion					Max	Avg Load		Annual
Account	Name	Service Address	Bill Rate	Days	Demand	Factor	Annual kWh	Revenue
613495001	VA DEPT OF CORRECTIONS	CAMP SEVENTEEN RD	132.00	365.00	24.00	51.5%	80516.00	7108.00
713450005	DEPT OF CORRECTIONS	CAMP SEVENTEEN RD ADMIN	132.00	365.00	27.00	46.1%	81135.00	7209.00
2306192507	DEPT OF CORRECTIONS	421 BARNFIELD RD	135.00	365.00	1081.00	72.8%	5999700.00	378265.00
2306192507	DEPT OF CORRECTIONS	421 BARNFIELD RD	132.00	365.00	81.00	63.5%	385520.00	31009.00
4623430008	VA DEPT OF CORRECTIONS	CAMP SEVENTEEN RD	132.00	365.00	10.00	49.1%	31818.00	3082.00
9933380009	VA DEPT OF CORRECTIONS	CAMP SEVENTEEN RD	132.00	365.00	12.00	23.5%	18607.00	1860.00





The property boundary has a strange section that is owned by an adjacent property owner. This could affect PV placement.

Haynesville Correctional Parcel 650 Barnfield Rd Haynesville, VA 22472 Richmond County

Site Visit Photos



